

Area 1 Softhatchee Creek (Swayback Slough) from above Collier Bridge out to the public ramp on Coosa River

For Info or To Volunteer, visit <u>www.lakejordanhobo.org</u>

В

Н



Area 2 Public Ramp to and including Lake Jordan Marina

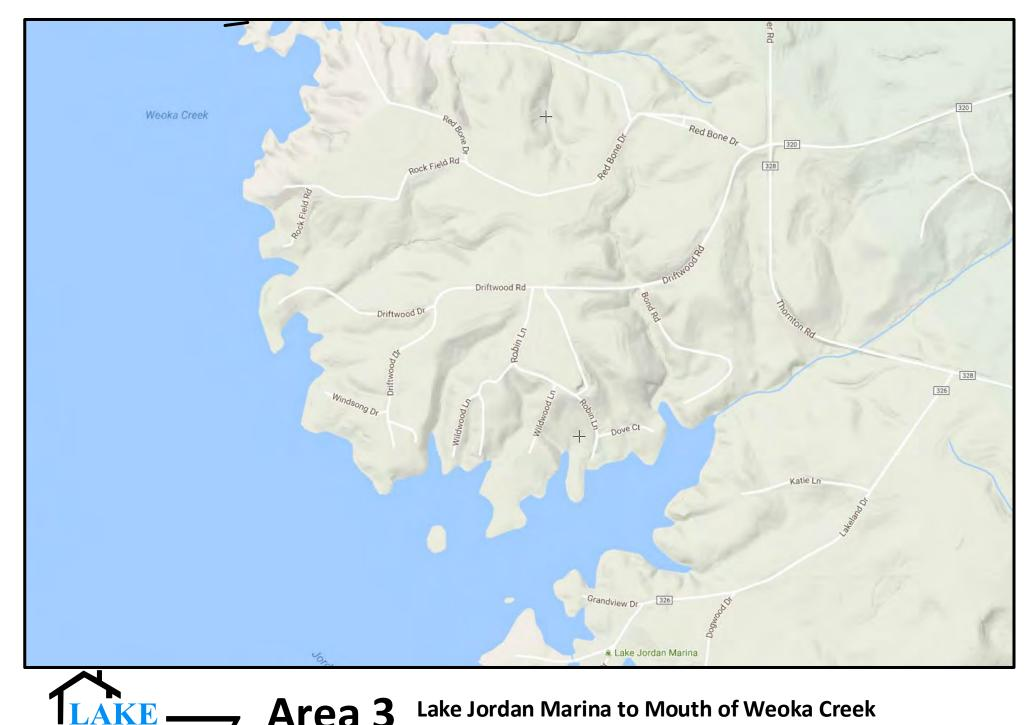
For Info or To Volunteer, visit <u>www.lakejordanhobo.org</u>

JORDA

0

Η

B



Area 3 Lake Jordan Marina to Mouth of Weoka Creek

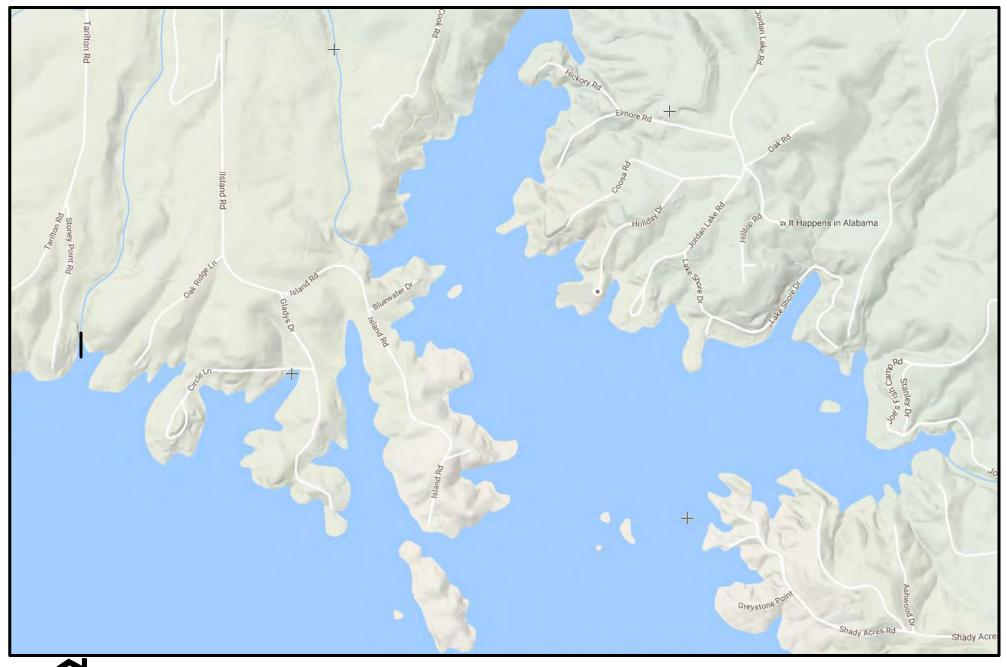
For Info or To Volunteer, visit <u>www.lakejordanhobo.org</u>

JORDA

0

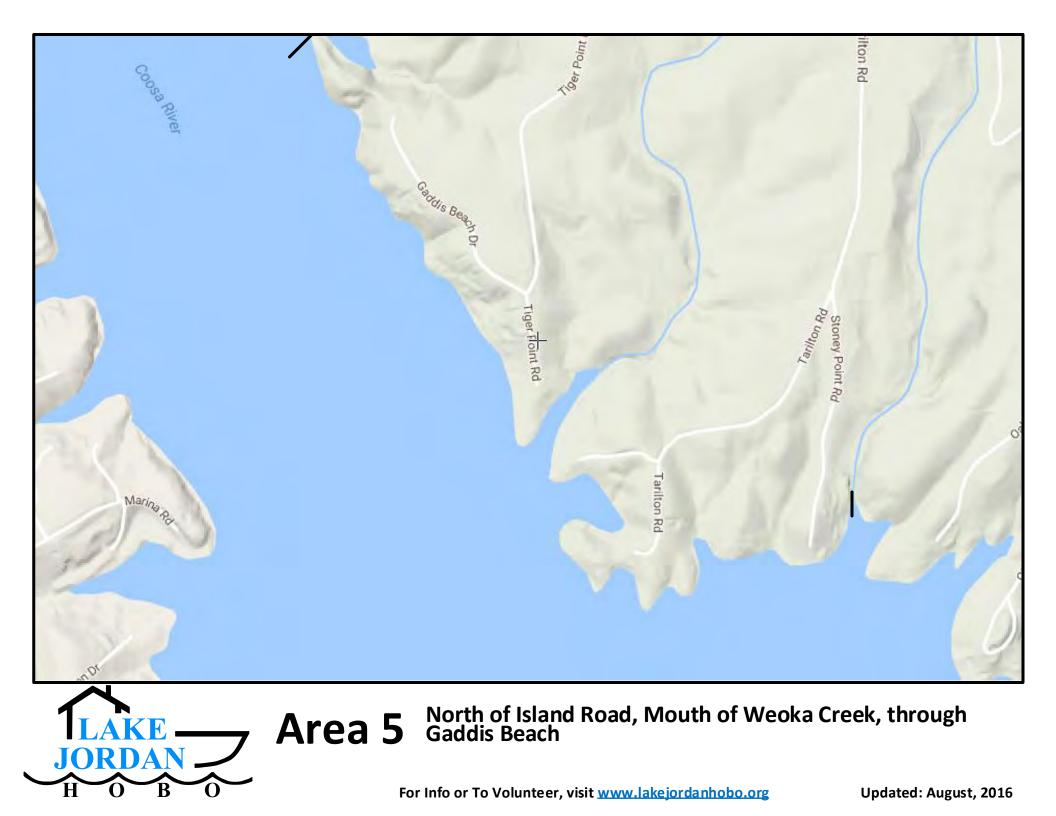
Η

B



Weoka Creek including Holiday Shores , Island Road and Tributaries

For Info or To Volunteer, visit <u>www.lakejordanhobo.org</u>





Area 7 Jordan Dam and includes Canal, Walter Bouldin Dam and Back end of Canal

For Info or To Volunteer, visit www.lakejordanhobo.org

LAKE JORDA

()

Η

B



Area 8 West Side of Canal up to and Including Bonner's Point

For Info or To Volunteer, visit <u>www.lakejordanhobo.org</u>

JORD

0

Η

B

0



Area 9 Bonner's Point through Funderburg Terrrace Subdivision (includes Donehoo Slough)

For Info or To Volunteer, visit www.lakejordanhobo.org

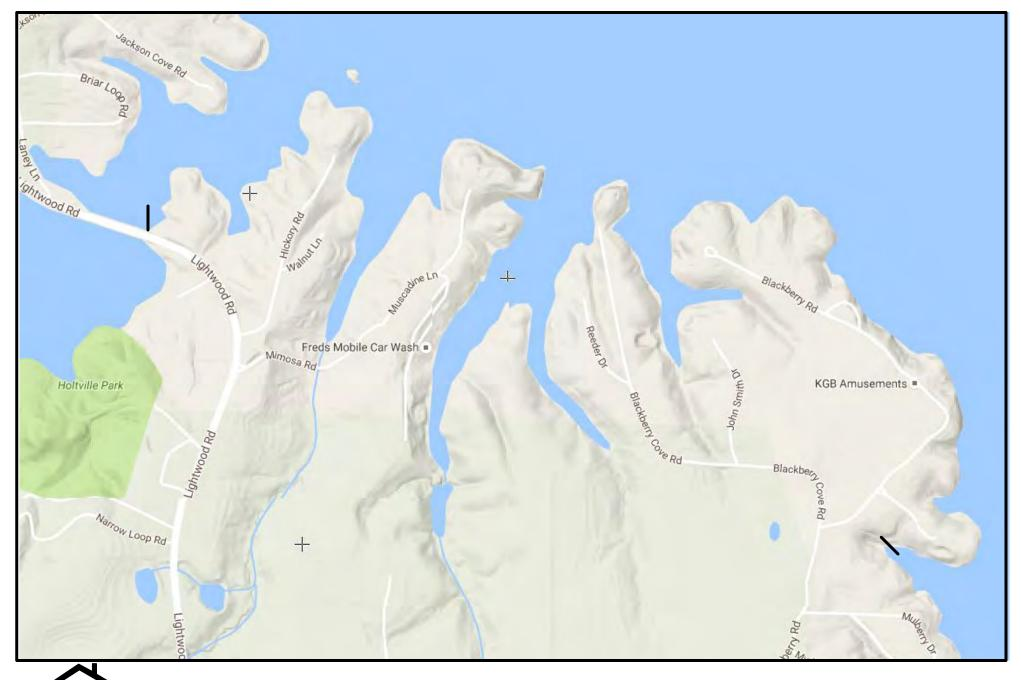
JORD

0

B

()

Ή



Area 10 Funderburg Terrrace Subdivision to but not including Shoal Creak Area (Blackwell's)

For Info or To Volunteer, visit www.lakejordanhobo.org

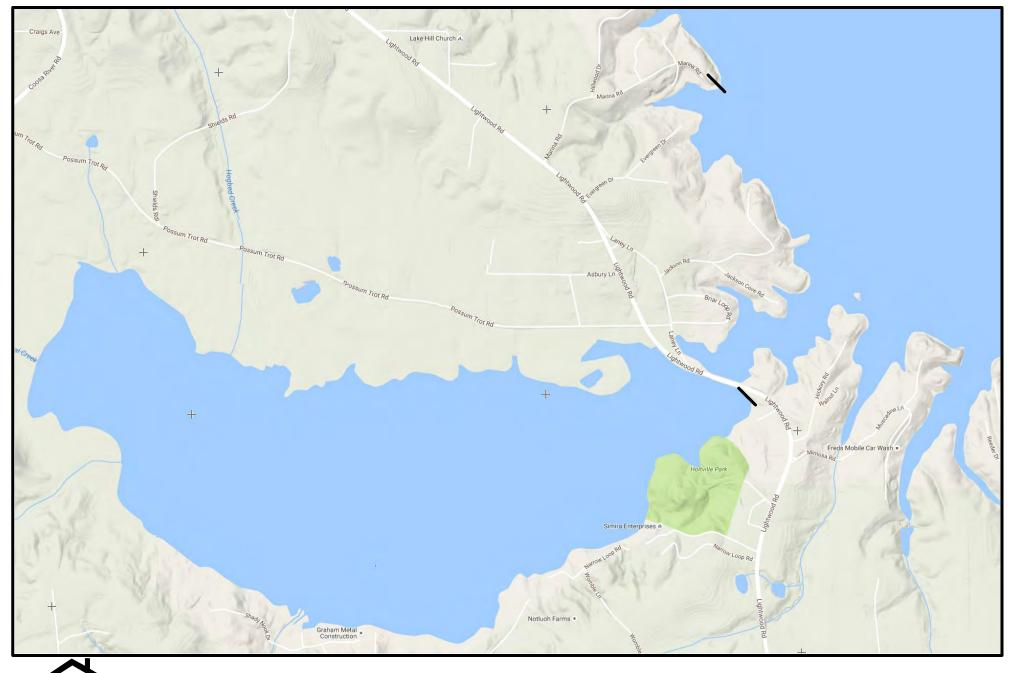
LAKE

B

JORDA

0

Η



Area 11 Total shoreline of Shoal Creek (Blackwell Slough) and up to old Fishtails Restaurant

For Info or To Volunteer, visit <u>www.lakejordanhobo.org</u>

JORD

0

Η

B